WELCOME to our first engagement session! Your input will help shape the future of Kings Community Nature Space

ESTABLISH VISION

Guiding the future

WE ARE HERE!

We appreciate your time and effort. Thank you in advance for sharing with us

We ask that everyone:

- •Share the responsibility for an effective meeting
- •Ensure everyone has a voice
- •Challenge ideas, not people
- •Speak to be understood, and listen to understand



SURVEY NO. 1

- Collect feedback on key questions about the park's future
- **ENGAGEMENT EVENT NO. 2**
- Identify draft VISION statement and goals
- Discuss management models & collect community input

This is just the first phase of several phases to bring the community's vision for the space to life! This will be a long-term investment We'd like to recognize the community's effort and commitment to help us arrive at this point in this

• Respect the diversity of experience and wisdom of all participants

For more information, visit: SAANICH.CA/KINGS

SURVEY NO. 2

 Collect feedback on Engagement Event No. 2



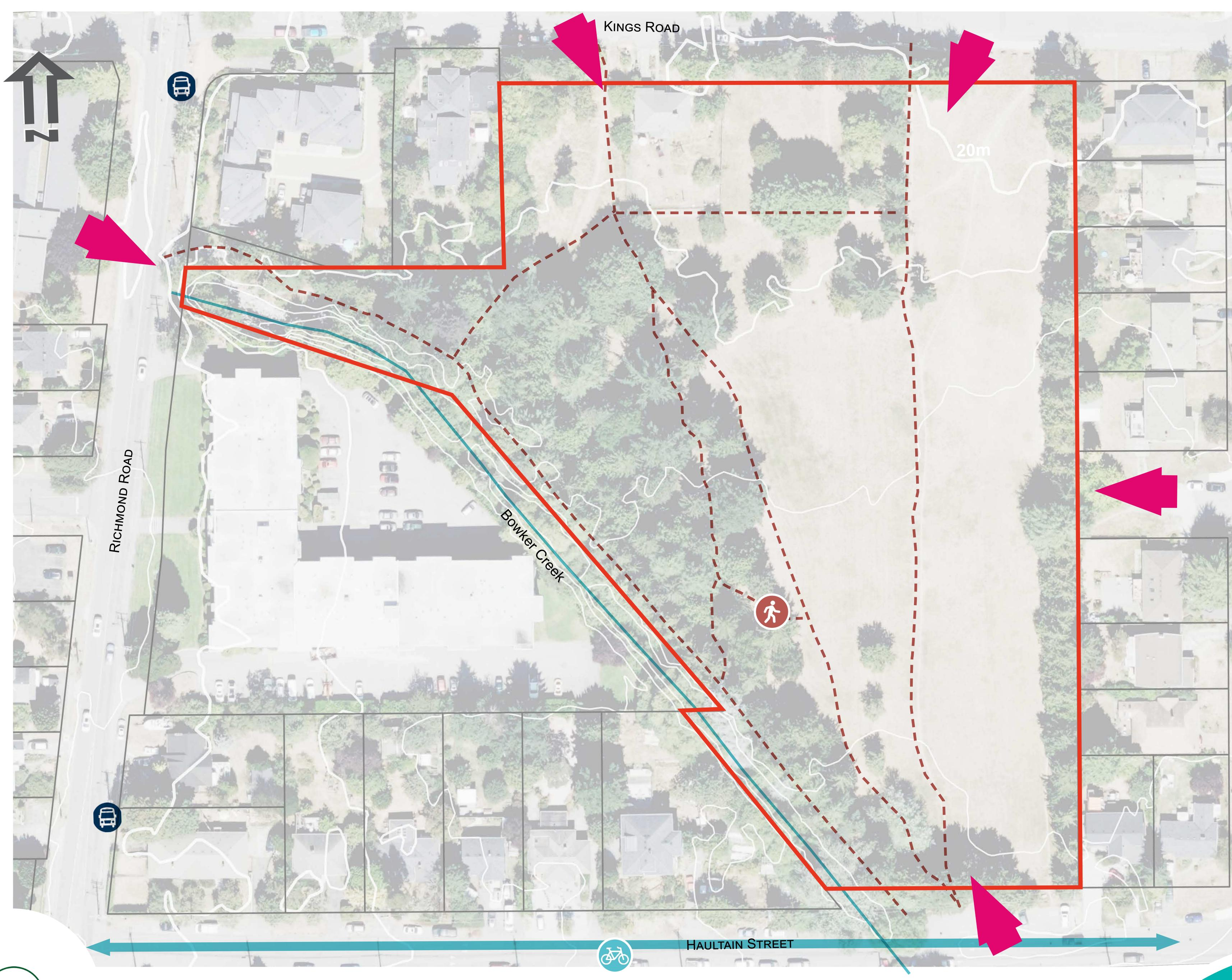




ENGAGEMENT SUMMARY & PRESENTATION TO COUNCIL

> • We will share what we hear to inform **Committees' &** Council's decision making

KINGS COMMUNITY NATURE SPACE



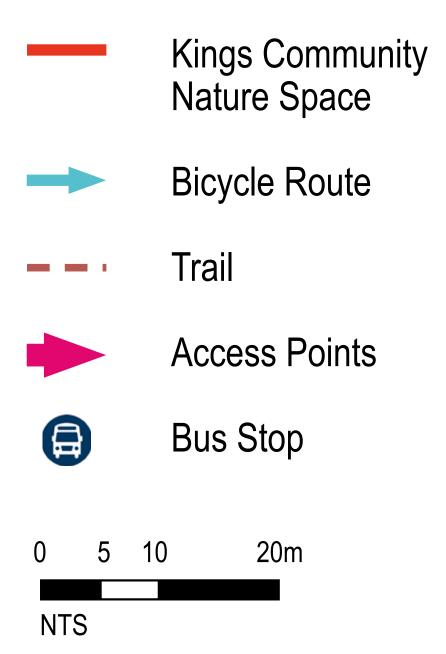


For more information, visit: SAANICH.CA/KINGS

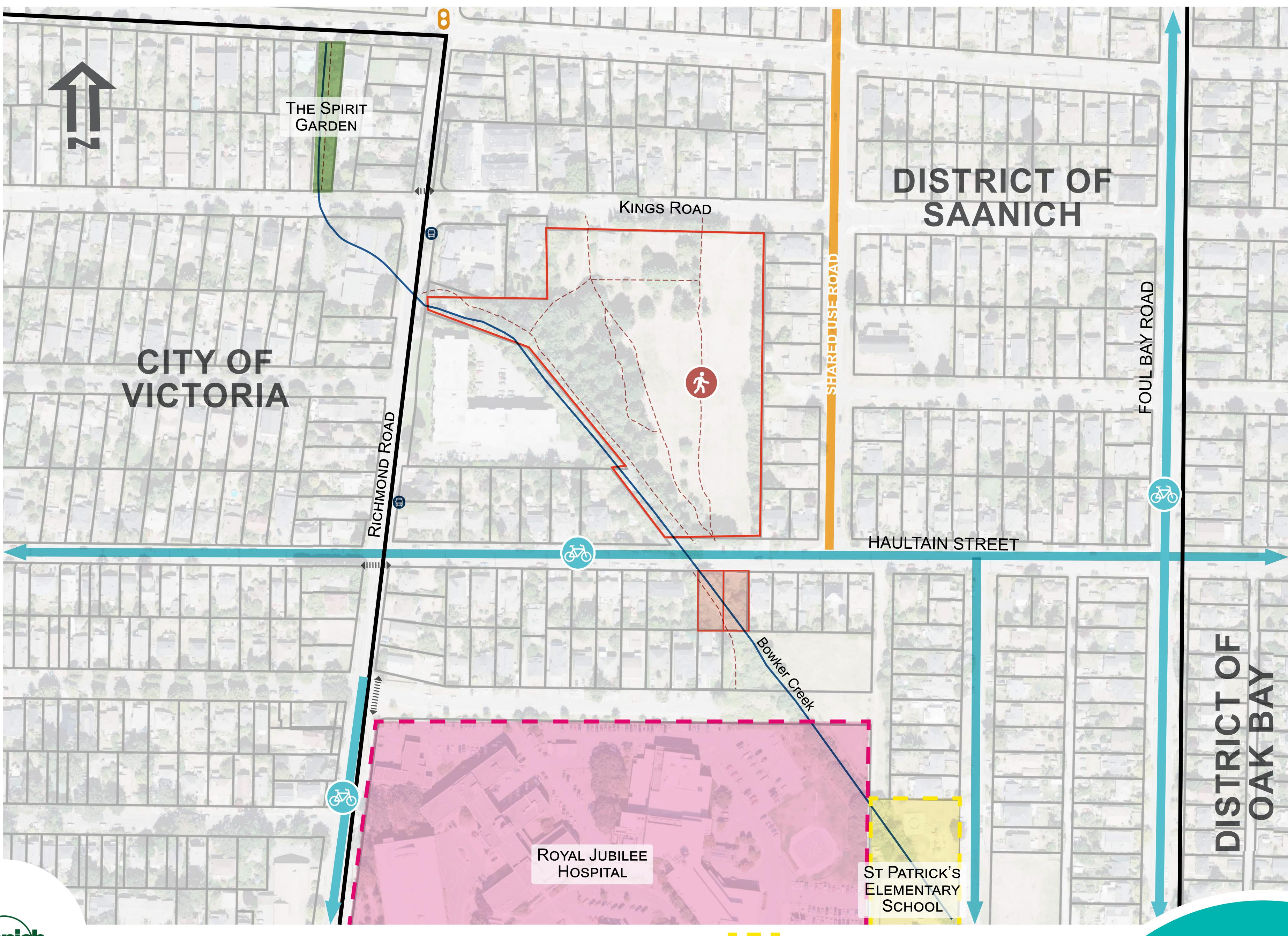


LEGEND

DEAN AVENUE







LOCAL AREA CONTEXT

For more information, visit: SAANICH.CA/KINGS

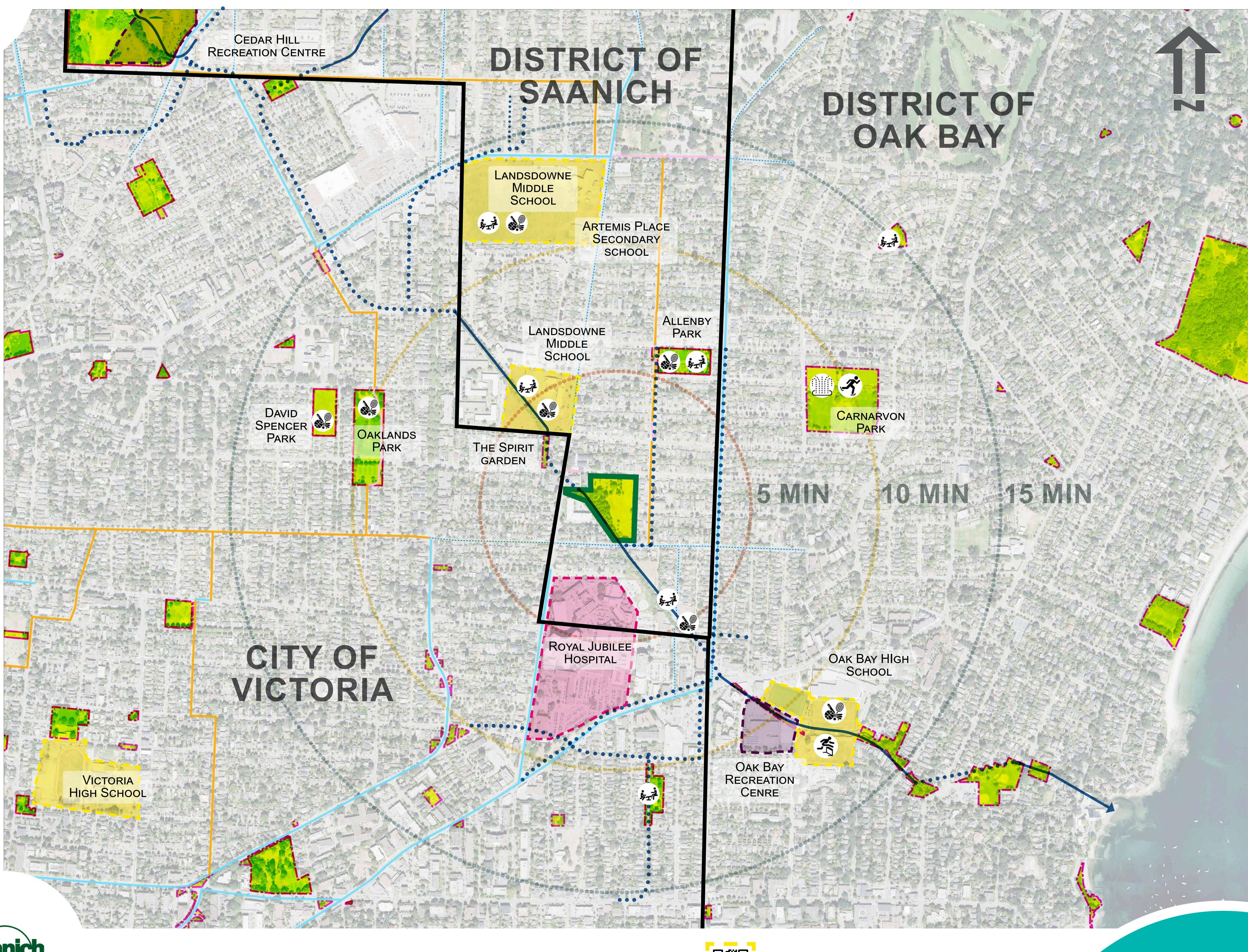


4 24	100	1
They among the state		
9		
The steer Her	10	191.8
400 at 1	77.00	
16	1	
Pi storts	100	
		1 2
JA' Wat		10.
1 - march		10
		1
R. 1967	-	Sug
-		
	1-21	J
the wester		E past,
	1	1.0
The state	1 3 3 6	8
	N.F.	
14		
the other		1
and in the	1	1
Sec. 5	E	1
1 85		1
W. Incast Im-	- 1-1	Di
1000	-	0
At the		1
AL AL		-
1 TA 14	-	
	1930	
C BALLAN V	1.7	5
	the s	1.12
	19-11	-
and started		
and a speed		
A DE Y	Sec. 1	
A. Serie	21	15
	-	1 24
1	and and	States 12
	1 4	
11 - 34	Cop.	- 3
Kand P		(mar

LEGEND

	Kings Community Nature Space
	Municipal Boundary
	Bicycle Route
	Trail
	Bus Stop
4 111)	Crosswalk
8	Solar Crosswalk Beacon
	District Owned Lot
0 5 10 NTS	20m

MUNICIPAL CONTEXT





For more information, visit: SAANICH.CA/KINGS

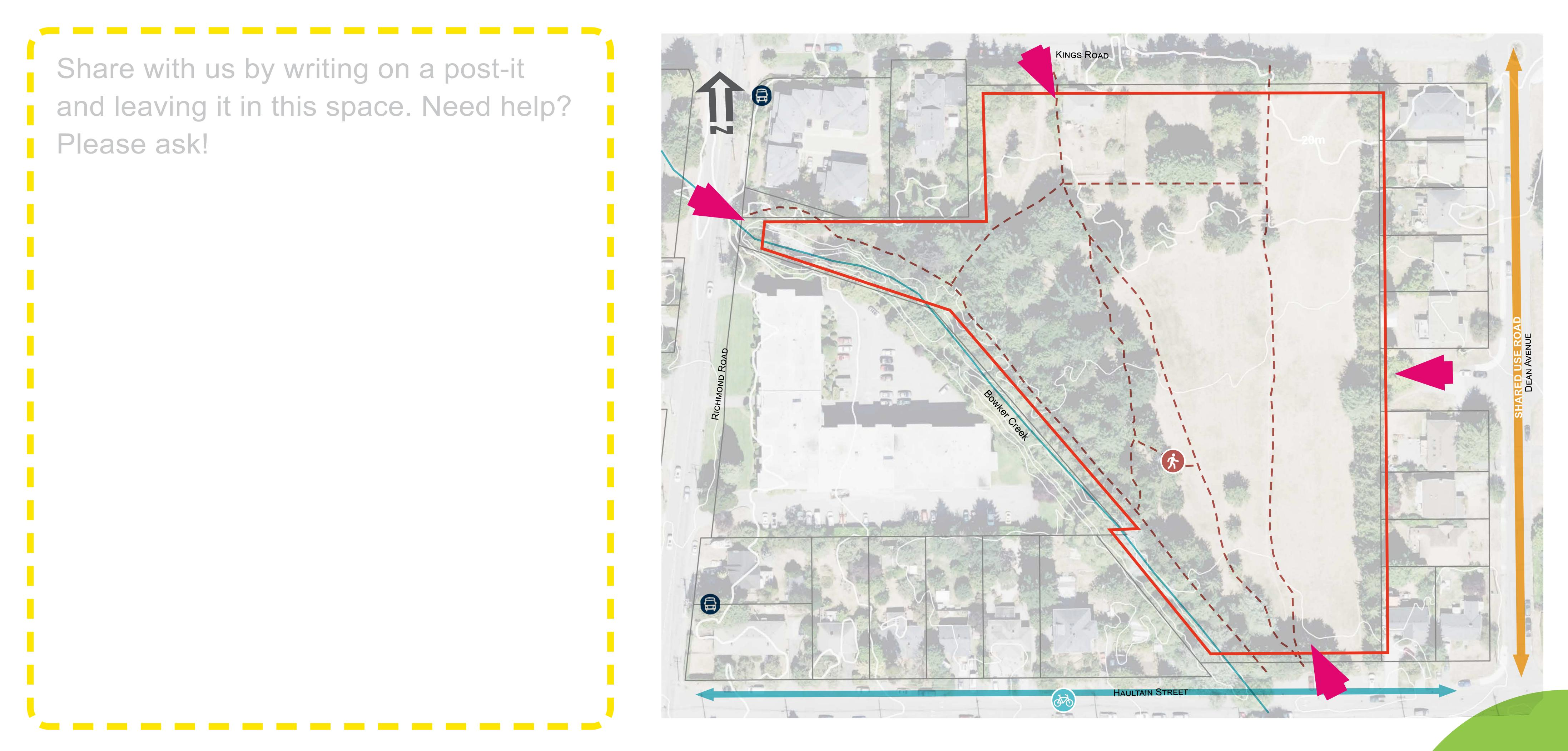


LEGENI	כ
	Kings Community Nature Space
	Municipal Boundary
	Bicycle Lane
	Bicycle Route
	Off-road Cycleway
	Shared Cycleway
	Bowker Creek Channels & Tributaries
••••	Bower Creek Culverted Channels & Tributaries
	Parks & Open Space
	School Sports Fields
	Recreation Centres
2	Athletic Park
ġ. Ţ.z.	Playground
Ţ.	Rink
ШÓ	Splash Pad
	Sports field/Court
75	150 300m

NTS

HOW DO YOU CURRENTLY USE THIS SPACE?


Some questions to consider: What makes this space important to you? What activities do you do most often in this space? What is your favorite thing about this space?












WHAT IS YOUR VISION FOR KINGS COMMUNITY NATURE SPACE?

Place your key words in this space with the post-its provided at your tables.









1